

Campdown, **Purbrook**

Development Control Forum

28th February 2018

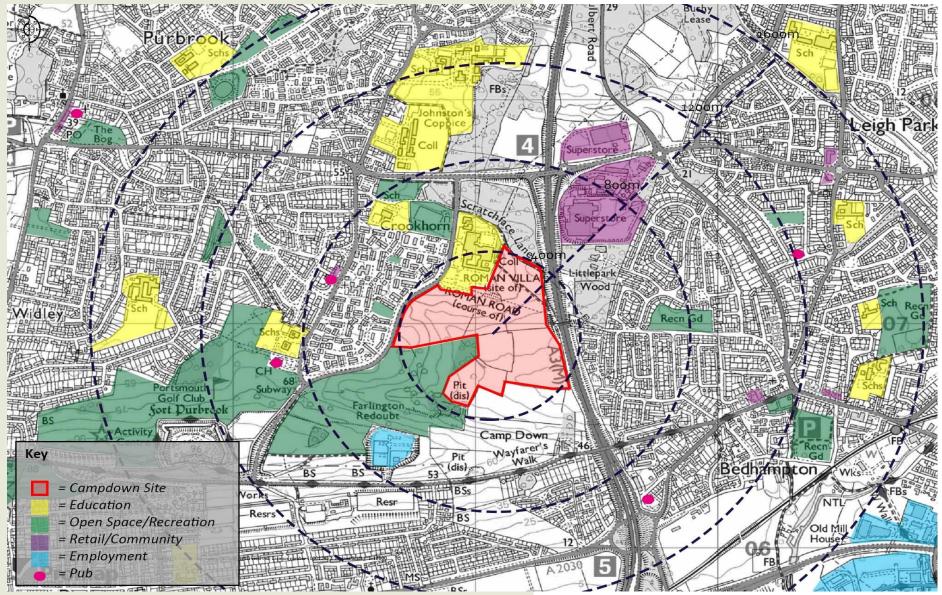
Site Location





Site Context





Policy Position

Identified in Housing Position
Statement as suitable for "early release"

Proposed for allocation as part of Draft
Local Plan (H41)

Proposal

- ■735 new homes
- 30% affordable housing (220 homes)
- •Mix of 1 and 2 bed flats and 2, 3 and 4 bed homes
- Large areas of Public Open Space
- Land for Sports Pitches

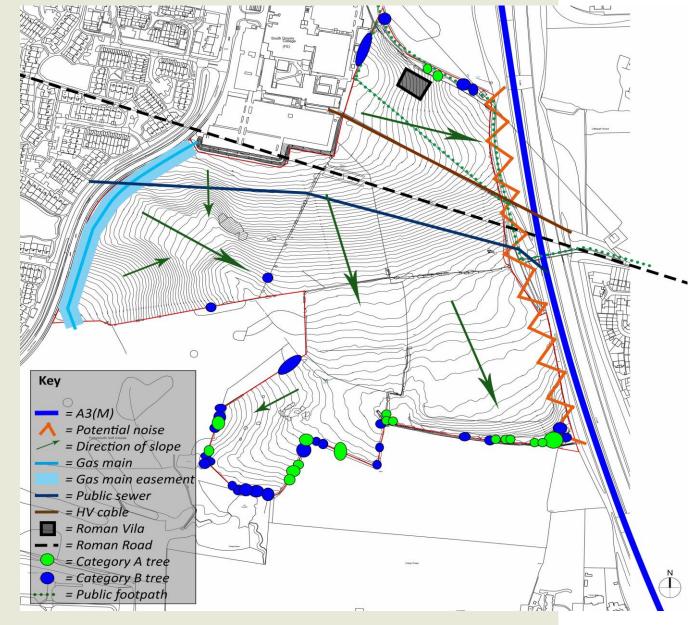


Site Facts

- 65.99 acres in size (26.7ha)
- A3(M) to the East
- College Road to the West
- Littlepark Wood to the North
- Portsmouth Golf Course to the South

Opportunities & Constraints





Key Issues

- Topography
- A3(M) to the East
- Archaeology
- Ecology
- Trees
- Services
- Access
- Landscape
- Highway Network

Landscape

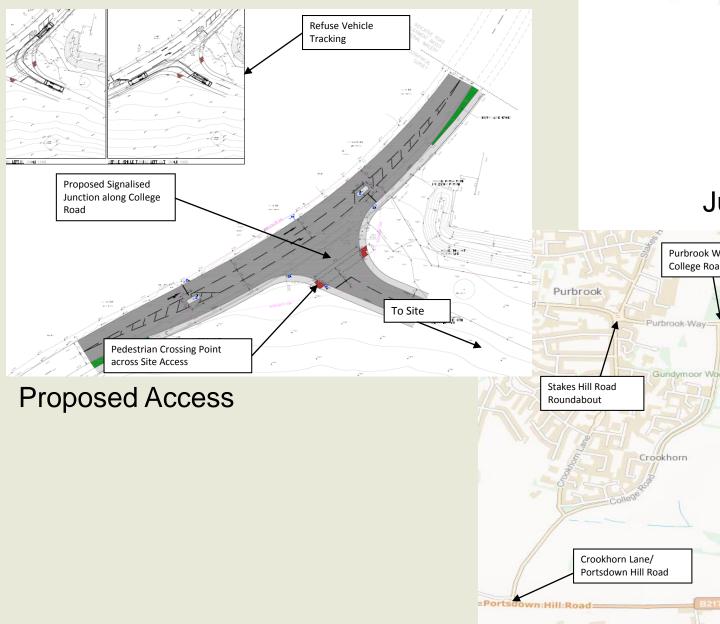




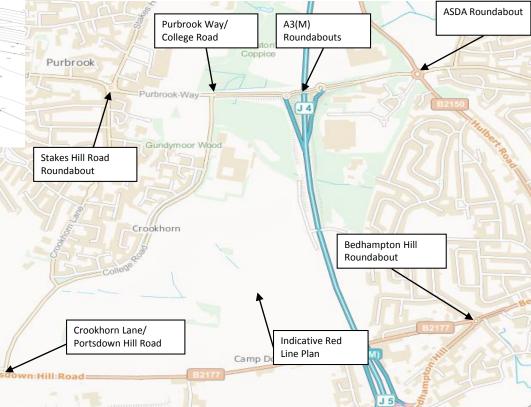


Highways & Transport



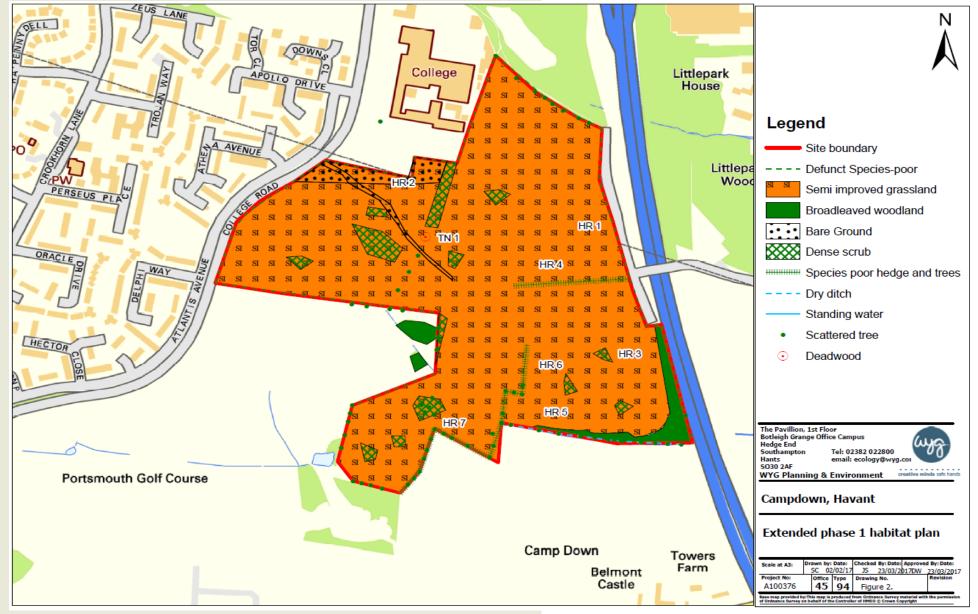


Junctions to be assessed



Ecology





Overall Site Masterplan





Phase 1 Detailed Layout



