### Proposed Residential Development, Lower Road, Bedhampton, Hampshire









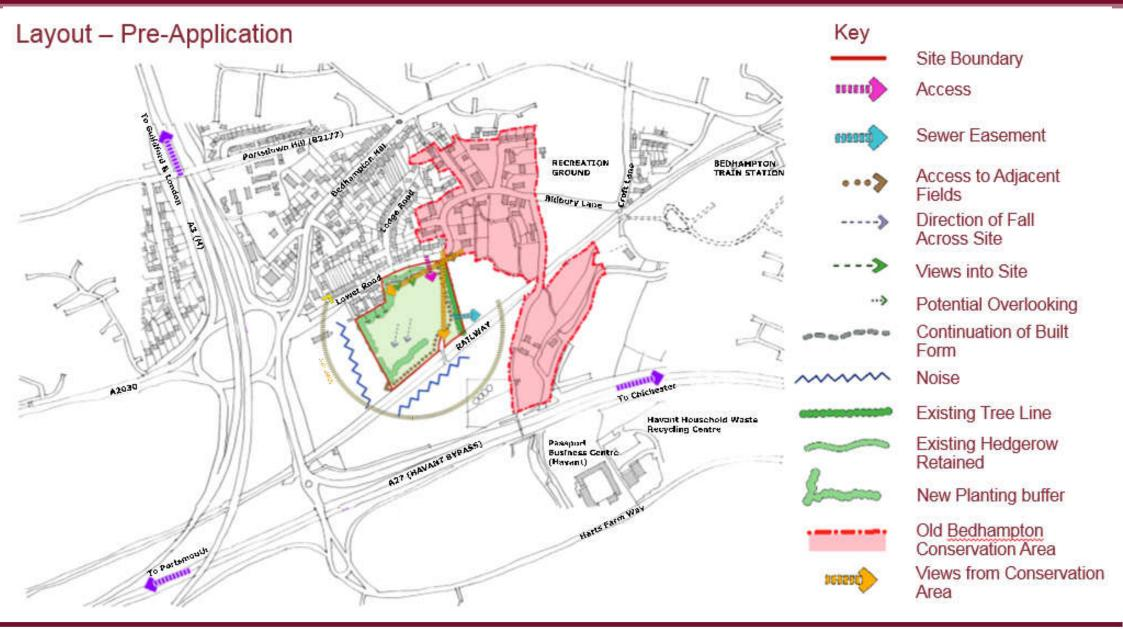








# Proposed Residential Development, Lower Road, Bedhampton, Hampshire Opportunities and Constraints Plan









# Proposed Residential Development, Lower Road, Bedhampton, Hampshire Original Layout









### Proposed Residential Development, Lower Road, Bedhampton, Hampshire

### Post Pre-app and Public Consultation Layout









# Proposed Residential Development, Lower Road, Bedhampton, Hampshire Indicative Street Scenes and Images





Street Scene Along Lower Road Frontage



Indicative style for courtyards









### Proposed Residential Development, Lower Road, Bedhampton, Hampshire

#### Landscape Strategy

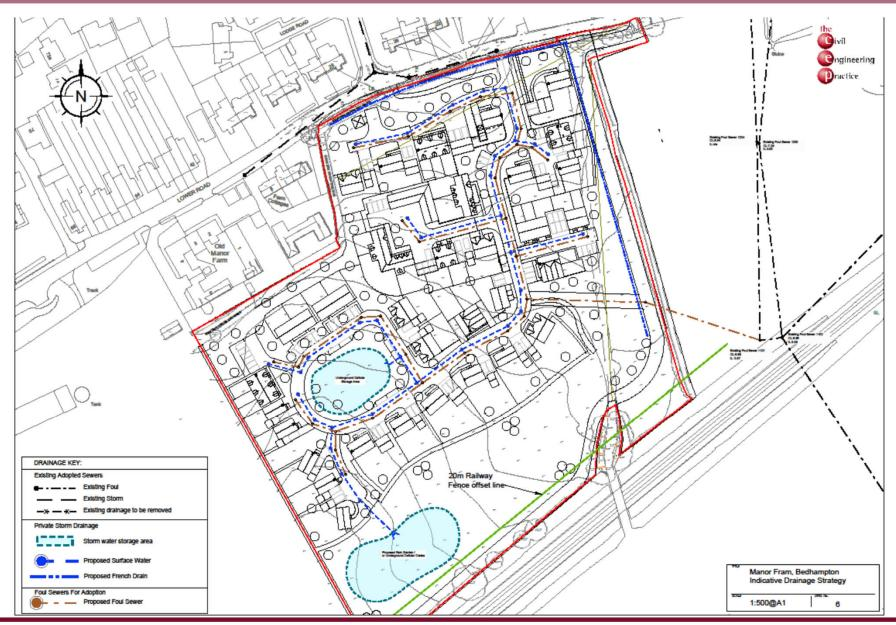








## Proposed Residential Development, Lower Road, Bedhampton, Hampshire Drainage Strategy









# Proposed Residential Development, Lower Road, Bedhampton, Hampshire Highways

#### **Highways and Transport**

#### NPPF Paragraph 32

- "The opportunities for sustainable transport modes have been taken;
- Safe and suitable access to the site can be achieved for all people; and
- Development should only be prevented or refused on transport grounds where the residual cumulative impacts of development are severe".

- Very good local accessibility
- Site access agreed with HCC
- Lower Road is lightly trafficked
- Very low vehicle speeds
- Exemplary highway safety record
- Less than one new vehicle every two minutes
- Pedestrian environment examined and unaffected
- Imperceptible wider traffic impact.

Only very significant traffic impacts should prevent otherwise acceptable development



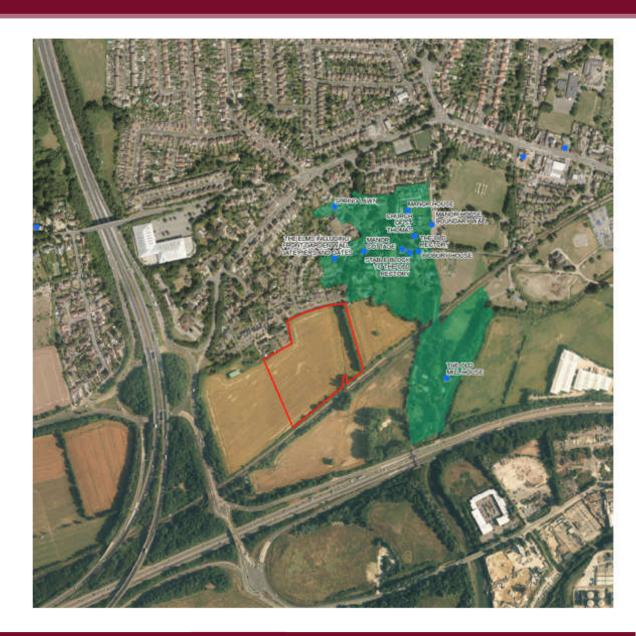






### Proposed Residential Development, Lower Road, Bedhampton, Hampshire Heritage

- Old <u>Bedhampton</u> conservation area was designated in 1980, when 20<sup>th</sup> century infill was largely complete
- Boundary of conservation area is tightly drawn
- Northern portion of conservation area derives strong character from historic buildings set within enclosed and intricate roads
- Recreation ground and extant rural farmland east of Mill Lane adds to the character here
- Few views out from the conservation area to surrounding land
- Major highways are not a strong presence but road noise and the presence of the railway is a significant factor in places.











### Proposed Residential Development, Lower Road, Bedhampton, Hampshire Heritage

- A detailed heritage assessment has been undertaken
- Findings from our site visit resulted in amendments
- Visual relationships within the conservation area are restricted to short internal views
- Dominant character of setting of listed buildings & conservation area is 20<sup>th</sup> century housing, with the older buildings now a very small proportion
- Development of the site will not lead to an appreciable change to the character, appearance or significance of the Old Bedhampton conservation area

