# Land south of Barton Road, Havant: a proposal for 175 new homes

A presentation on behalf of Chidden Farms





## **Ecological Constraints**

- Small reptile population present on rough grassland
- A solitary common pipistrelle bat roost situated within a mature field tree
- Some botanical value in the semi-improved grassland bordering Bartons Road

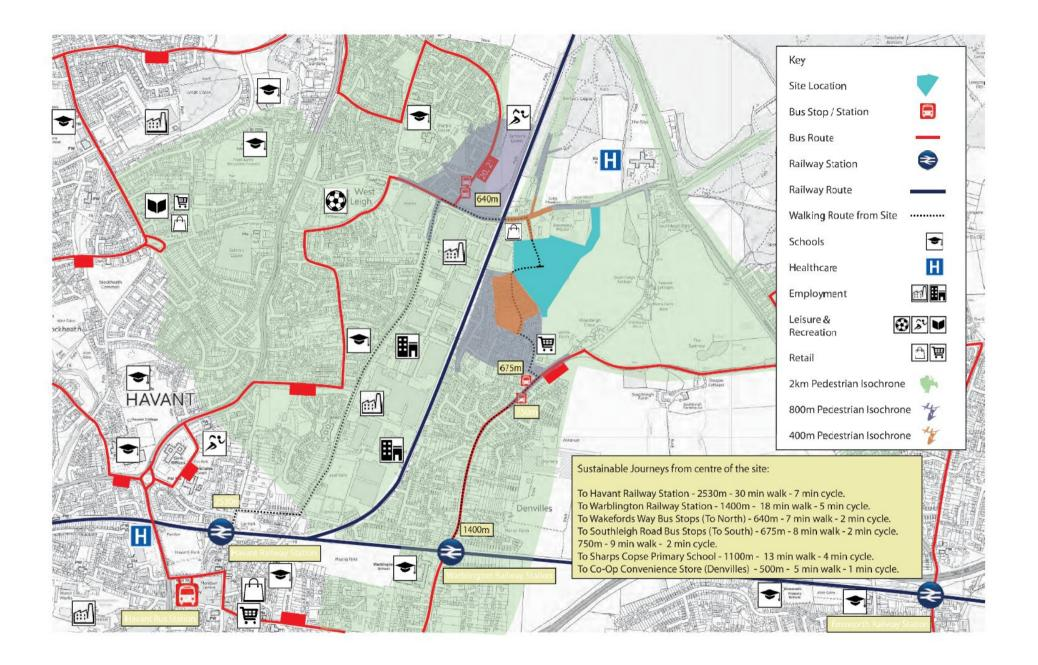
### **Ecological notes**

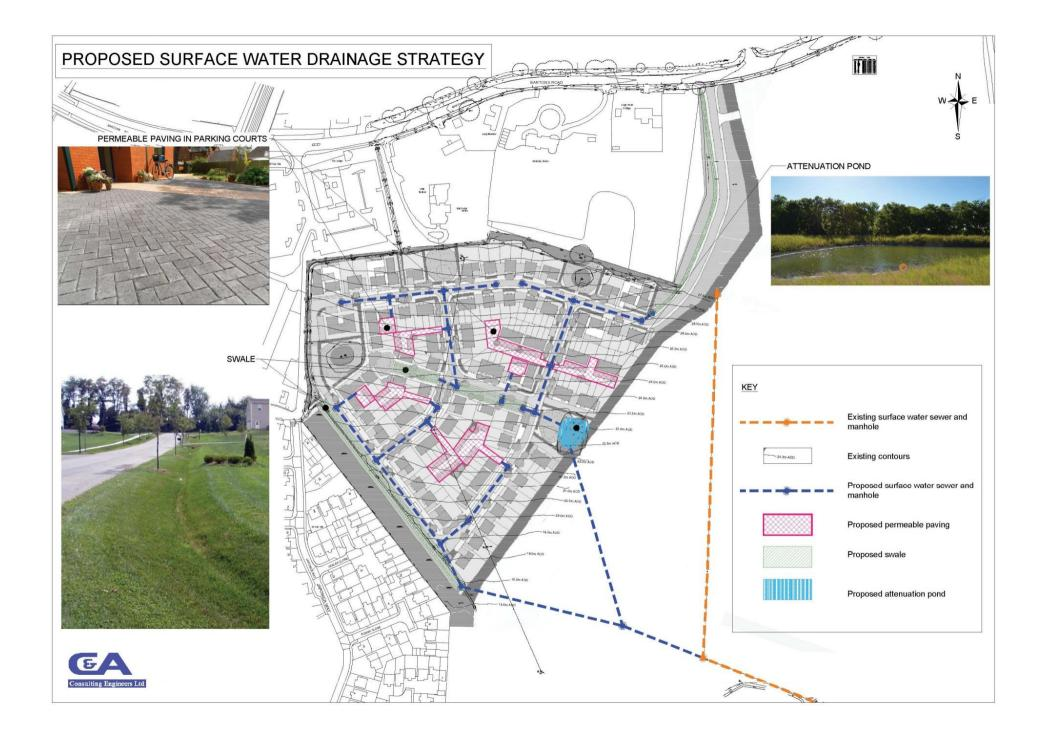
- Site set within a largely arable and sub-urban landscape
- No 'high value' habitats identified.
- the majority of the ecological value restricted to the grassland and site boundaries





# PROPOSED ACCESS STRATEGY PEDESTRIAN / CYCLE ROUTE 1 -million VEHICULAR SITE ACCESS MASTERPLAN PEDESTRIAN / CYCLE ROUTE 2 Photograph of Existing Footpath to / from Japonica Way Proposed Pedestrian / Cycle Route 2 Entry Cross Section Proposed Pedestrian / Cycle Route 1 Entry Cross Section Photographs of Existing Footpath to / from Bartons Road



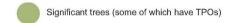


### **EXISTING LANDSCAPE**

#### KEY:







Public right of way

Long views across Solent













### CROSS-SECTION THROUGH ACCESS ROAD (LOOKING SOUTH)

